HF RADAR

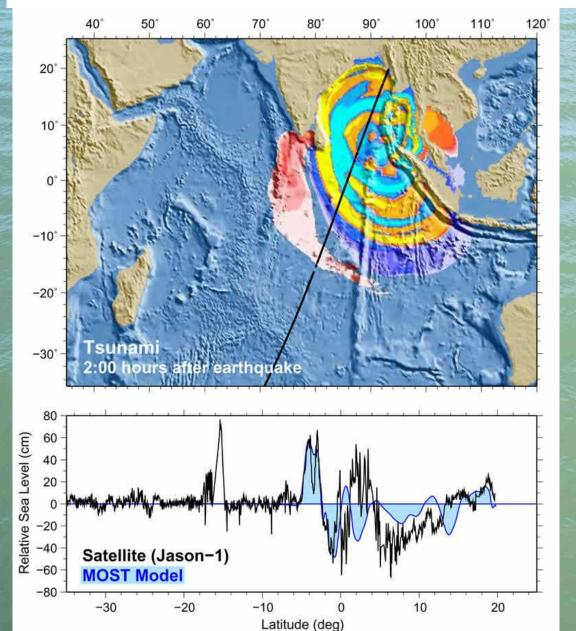
HF RADAR DETECTS AN APPROACHING TSUNAMI WAVE ALREADY IN DEEP WATERS

Long-Lih Huang¹, Anna Dzvonkovskaya², Mal Heron³

¹All-Star-Technology Co., Taipei, Taiwan ²Helzel Messtechnik GmbH, Kaltenkirchen, Germany ³James Cook University, Townsville, Australia



Andaman Island Earthquake 26 Dec 2004



ISUNAMI

Pty Ltd

Upper Panel: MOST Model Output Lower Panel: JASON-1 Altimetry

Typically, in deep water: Wavelength = 10-100 km Period = 20-40 min Celerity = ~170 m/s

Linear wave theory to transform a wave on the deep ocean into shallow water: D = reference deep water (3000 m) d = water depth a(D) = reference wave height in deep water (0.5 m) a(d) = wave amplitude v_m = maximum wave surge velocity at the surface

 $a(d) = a(D) \left(\frac{D}{d}\right)^{1/4} \quad (1)$ $v_m = a(d) \left(\frac{g}{d}\right)^{1/2} \quad (2)$

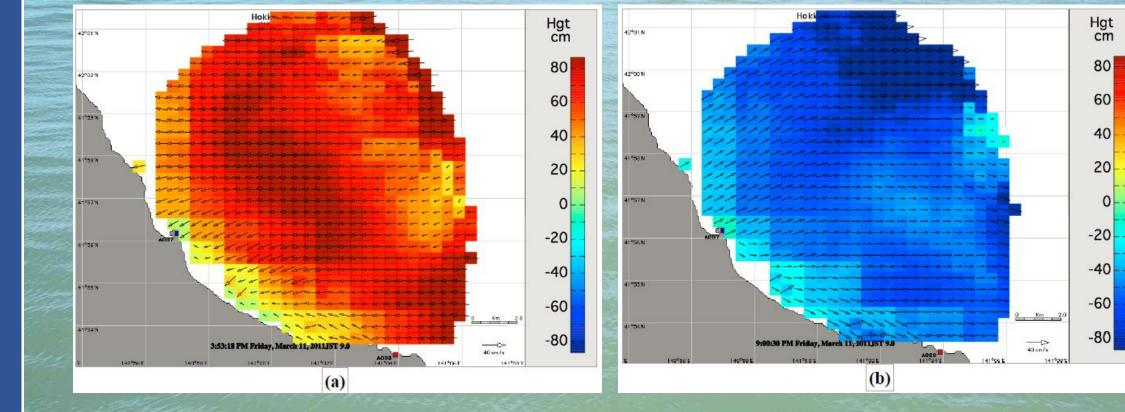
(1) Andaman earthquake: (1) a(3000) = 0.5 m (Jason data) $v_m(3000) = 0.029 \text{ m/s eqn(2)}$ a(100) = 1.17 m eqn(1)(2) $v_m (100) = 0.37 \text{ m/s} \text{ eqn(2)}$



HF RADARS HAVE SEEN TSUNAMIS

PortMan Remote Desen Sensing Pty Ltd Results from <u>SeaSonde crossed loop</u> radars show that tsunamis can be detected when they are on the shelf – in shallow water and at short ranges (0.2 to 12 km from the shore).

Results from a <u>WERA phased array</u> radar show that tsunamis can be detected in medium depth water (880m) at long ranges (>30 km).



AT

OND

ASA

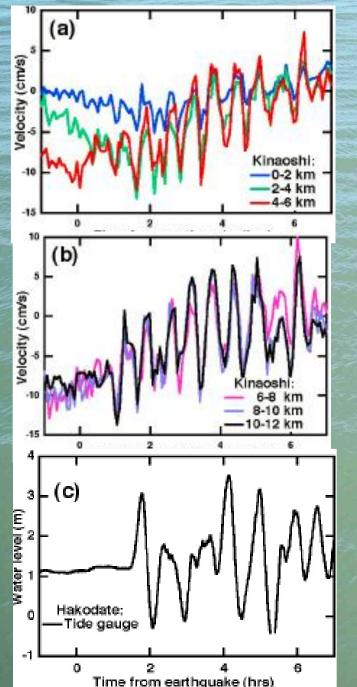
ш

Pty Ltd

The tsunami height superimposed on the total current velocity field measured by radars at Usujiri (blue dot) and Kinaoshi (red dot): (a) 11 March 2011, 15:53 JST; (b) 11 March 2011, 21:00 JST.

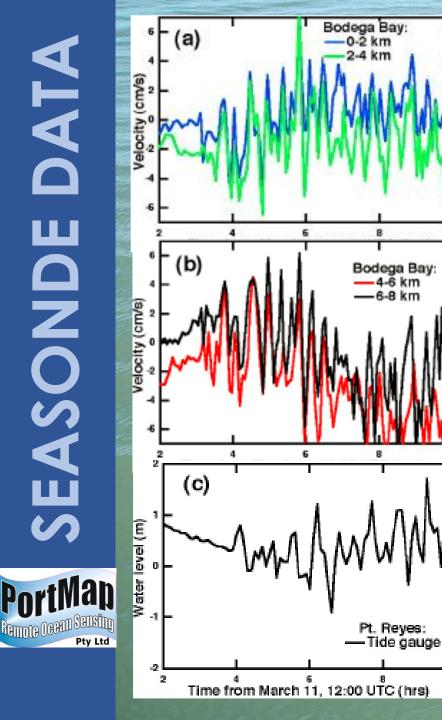
> TOHOKU Earthquake, 2011 CODAR SeaSonde Data Lipa et al., Remote Sens. 2011, 3, 1663-1679; doi:10.3390/rs3081663





Time series of velocity components from the Kinaoshi radar (42 MHz transmitter frequency) and simultaneous water level observations from the Hakodate tide **Radial velocity was** resolved gauge. perpendicular to the shore, and averaged over bands 2 km wide parallel to the depth contours.

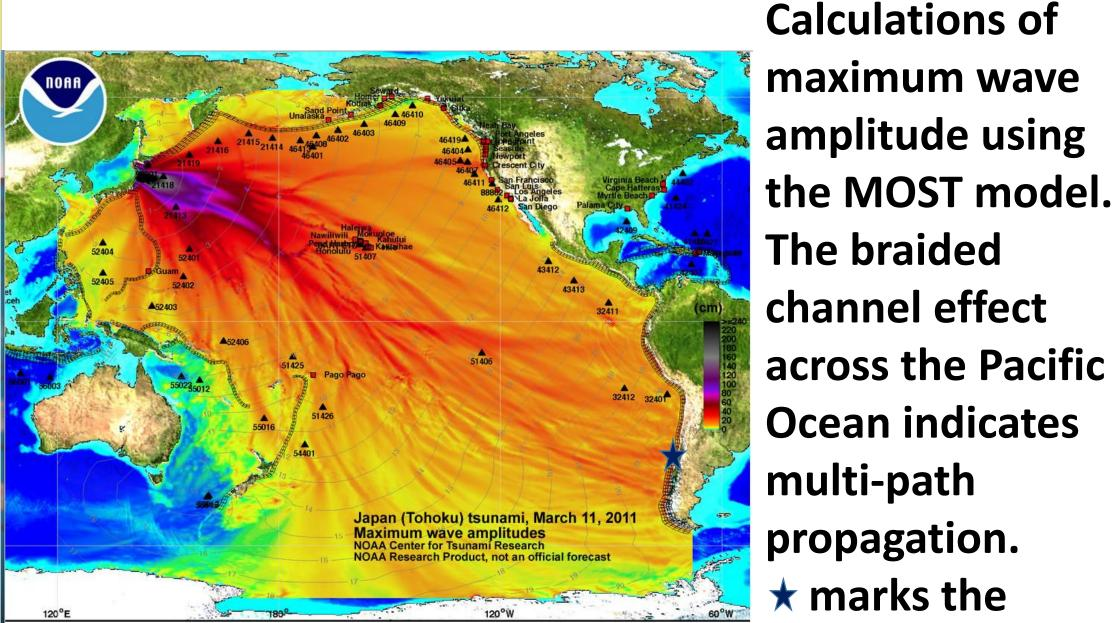
> TOHOKU Earthquake, 2011 CODAR SeaSonde Data Lipa et al., Remote Sens. 2011, 3, 1663-1679; doi:10.3390/rs3081663



Time series of velocity components from the radar Bodega at Bay and simultaneous water level observations from the Point Reyes tide gauge in California, USA. Radial velocities were resolved perpendicular to the shore, and averaged over bands 2-km wide parallel to the shore. The radar has 13 MHz transmit frequency and 2 km range increments.

> TOHOKU Earthquake CODAR SeaSonde Data Lipa et al., Remote Sens. 2011, 3, 1663-1679; doi:10.3390/rs3081663





http://nctr.pmel.noaa.gov

channel effect across the Pacific **Ocean indicates** multi-path propagation. ***** marks the WERA site in Chile

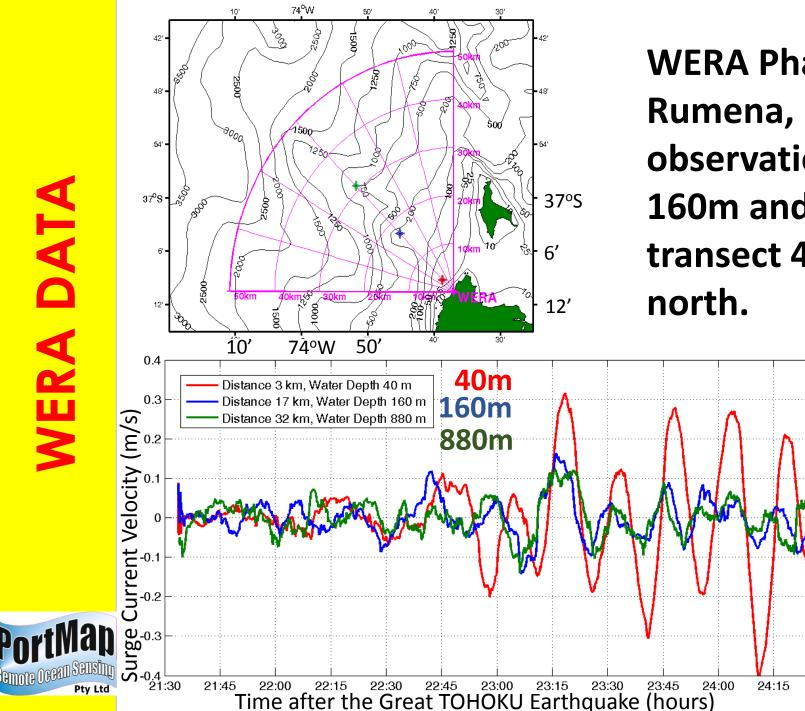
maximum wave

amplitude using





WERA Radar with an 8element phased array. Freq 22 MHz Max range 50km Range res:0.6km Sampling on 133s time series sliding in steps of 33s.



WERA Phased Array radar at Rumena, Chile made observations at depths 40m, 160m and 880m along the transect 45 degrees west of north.

24:30

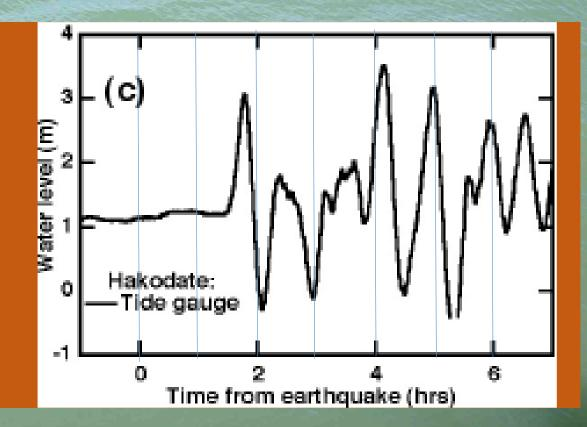
Phased Array radars have low noise and high sensitivity for Tsunami Monitoring.

To be useful in Monitoring Tsunamis, HF Radars need to have:

- 1. Time resolution of a few minutes;
- 2. Surface current resolution of a few cm/sec;
- 3. Long range capability.

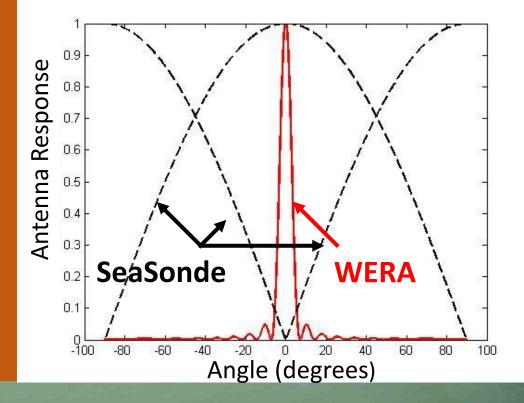
Time resolution of a few minutes:
Tsunami periodicity ranges from about 20 minutes to
1 hour.

A monitoring radar needs to return independent samples about every 3 - 5 minutes.



Time resolution of a few minutes: Long range SeaSondes integrate for 1-3 hours; Long range WERAs integrate for a few minutes.

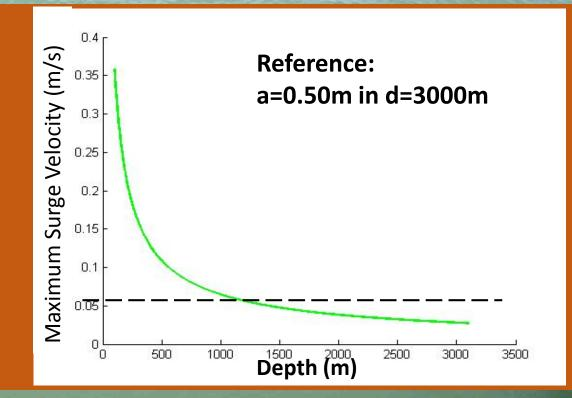
REASON: The SeaSonde is more exposed to atmospheric noise. Ratio of antenna noise (area under curves) is 1:31. This is overcome by integrating for 3 min: 1.5 hour.



Antenna Patterns

2. Surface current resolution of a few cm/sec. A tsunami with elevation 0.5m in deep water will have a maximum surge velocity of about 0.1 m/s at a depth of 500m (Linear Theory).


A Monitoring radar needs to have current resolution of at least 5 cm/s.



2. Surface current resolution of a few cm/sec.

Long range SeaSondes achieve surface current resolution of better than 10 cm/sec (MUSIC analysis).

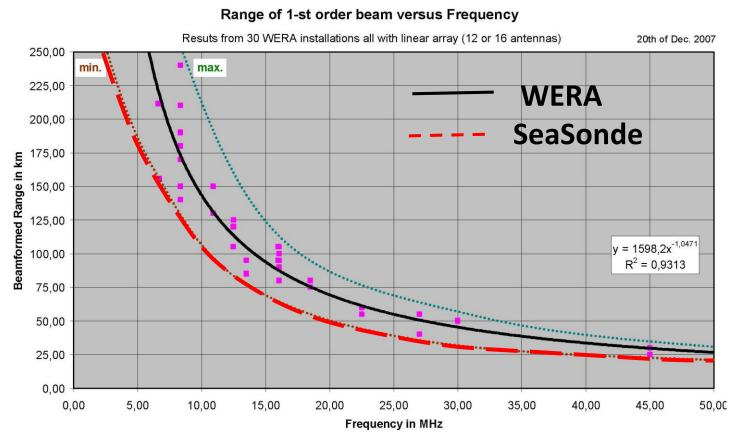
Long range WERAs achieve surface current resolution of better than 5 cm/sec (Auto Regression analysis).



Higher operating frequencies give better surface current resolution.

HF RADAR FOR TSUNAMI MONITORING 3. Long Range Capability A monitoring radar needs to achieve maximum range possible without

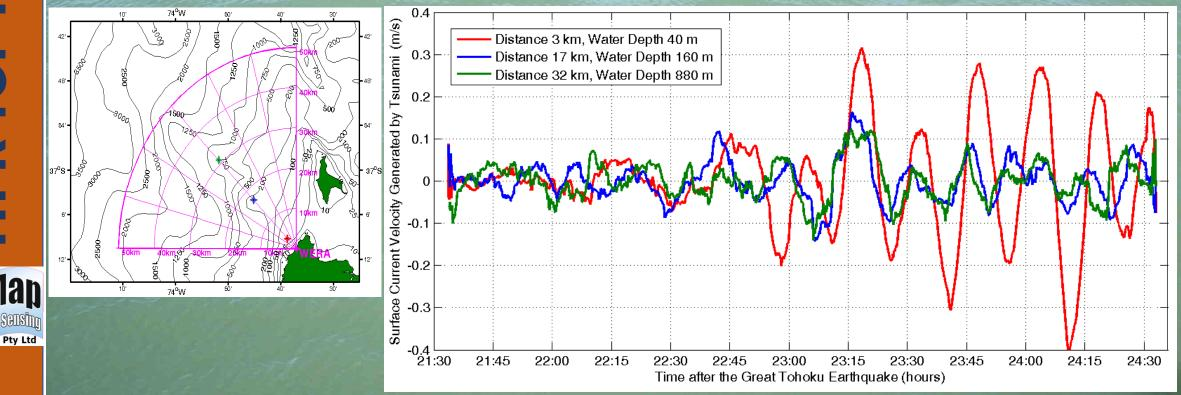
compromising time resolution, or surface current resolution.



The data points are for WERA radars, and an estimate of the variability is shown. The red dashed line is fitted to data from ACORN.

With ACORN configurations, the WERAs have about 30% greater range than SeaSondes at the same frequency.

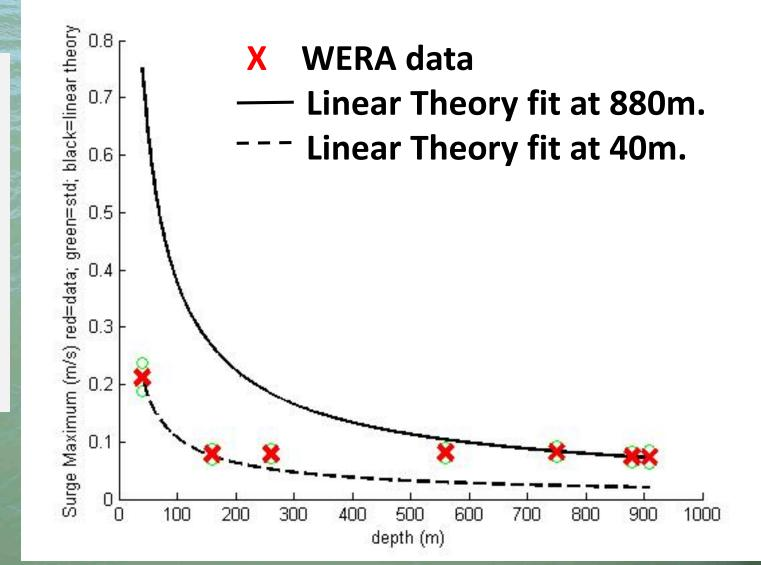
The WERA radar in Chile observed the tsunami in water 880m deep at a range of 32km.



Pty Ltd

HF RADAR FOR TSUNAMI MONITORING

The WERA radar in Chile showed that the tsunami was non-linear between 880 and 160m depths.



HF RADAR FOR TSUNAMI MONITORING Technical Summary

	PARAMETER	PREFERENCE	COUNTERPOINT	TRADE-OFF
	Time Resolution	Short	Increased Noise	Shorter Range
	Current Resolution	Short	Increase Frequency	Shorter Range
	Current Resolution	Short	Decreased Integration Time	Shorter Time Resolution
þ	Range	Long	Decrease Frequency	Longer Time Resolution Increased Current Resolution

HF RADAR FOR TSUNAMI MONITORING SUMMARY

The optimal system for monitoring tsunamis is:

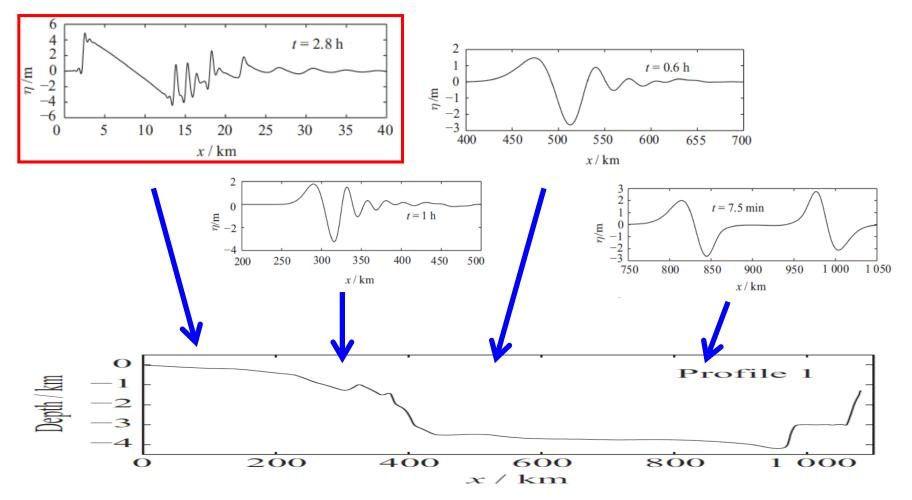
- 1. a narrow-beam phased-array radar (low noise);
- 2. sampling every 3-5 minutes (time resolution);
- 3. operating at low frequency (long range).

Note:

The range (operating frequency) is a trade-off against surface current resolution and the choice is sitespecific.

mal.heron@ieee.org I.I.Huang@stei.com.tw

Tsunami wave patterns in SCS



• South China Sea, Profile 1, M9.0

Hua Liu, SCSTW-7, November 2014

HF RADAR DETECTS AN APPROACHING TSUNAMI WAVE ALREADY IN DEEP WATERS

mal.heron@ieee.org

I.I.Huang@stei.com.tw